## REVISED DRAFT

## **PRINCETON JUNCTION**

## **REDEVELOPMENT STUDY AREA DETERMINATION OF NEED**

Township of West Windsor County of Mercer



Township of West Windsor 271 Clarksville Road West Windsor, New Jersey 08550 (609) 799-2400

The original of this report was signed and sealed in accordance with N.J.S.A. 45:14A-12

John Madden, P.P., AICP PP#1452

MC Project No. WWP-047

**Dated September 2005** 



## TABLE OF CONTENTS

INTRODUCTION	.1
Criteria for Redevelopment Area Determination DESCRIPTION OF PRINCETON JUNCTION STUDY AREA	.2 .3
Overview	.3
Development and Improvements Occurring in the Study Area	.4
Existing Land Use in the Study Area	.6
Zoning Characteristics in the Study Area. B-2 Business District (neighborhood center)	.8
P Business District	
R & D Research and Development District ROM-1 Research Office Limited Manufacturing District	
ROM-2 Research Office Limited Manufacturing District.	
ROM-4 Research Office Limited Manufacturing District	
Development Potential in the Study Area	13
Environmental Characteristics RELEVANT PLANNING STUDIES	
2001 Master Plan	13
1998 Princeton Junction Village Center Plan	15
Princeton Junction Station Area Vision Plan	17
Relationship to the State Development and Redevelopment Plan AREA EVALUATION FOR CONFORMITY WITH REQUIRED REDEVELOPMENT	17
CRITERIA	17
Study Approach	17
Study Conclusions and Recommendation	17

## Appendices

Appendix A.	Authorization Resolution Adopted by the Township Council
Appendix B.	Summary of Environmental Constraints in the Study Area
Appendix C.	Redevelopment Criteria Evaluation of Study Area Properties
Appendix D	Current Property Ownership by Block and Lot

## List of Maps

- Map 1. Redevelopment Study Area
- Map 2. Aerial Photograph
- Map 3. Property Ownership in the Study Area



- Map 4. Existing Land Uses
- Map 5. Current Zoning
- Map 6. Environmental Constraints
- Map 7. Concept Plan for Princeton Junction Village Center
- Map 8. Properties in the Princeton Junction Study Area meeting Criteria "C" Conditions
- Map 9. Properties in the Princeton Junction Study Area meeting Criteria "D" Conditions
- Map 10. Properties in the Princeton Junction Study Area meeting Criteria "E" Conditions
- Map 11. Properties in the Princeton Junction Study Area meeting Criteria "H" Conditions
- Map 12. Properties in the Princeton Junction Study Area meeting One or more of the Criteria other than Criteria "H" for determining an area in need of redevelopment



## **INTRODUCTION**

The purpose of this report is to determine whether all or parts of West Windsor's Princeton Junction area, as shown on Map 1. Redevelopment Study Area, qualify as an Area in Need of Redevelopment as defined by the Local Redevelopment and Housing Law (NJSA 40:12A-1 et seq., herein referred to as LRHL). This analysis has been conducted pursuant to the LRHL, which specifies the conditions that must be met within the delineated areas and the process to be undertaken by the Planning Board during the investigation.

This report is written pursuant to Section 6 of the LRHL (NJSA 40:12A-5) that requires the following:

- a) No area of a municipality shall be determined a redevelopment area unless the governing body of the municipality shall, by resolution, authorize the Planning Board to undertake a preliminary investigation to determine whether the proposed area is a redevelopment area according to the criteria set forth in Section 5 of the P.L. 1992(C.40A:12A-5)... The governing body of a municipality shall assign the conduct of the investigation and hearing to the Planning Board of a municipality.
- b) (5) After completing its hearing on this matter, the Planning Board shall recommend that the delineated area, or any part thereof, be determined, or not be determined, by the municipal governing body to be a redevelopment area. After receiving the recommendation of the Planning Board, the municipal governing body may adopt a resolution determining that the delineated area, or any part thereof, is a redevelopment area.

The Township Council, in a resolution dated April 12, 2004, requested that the Planning Board undertake a preliminary investigation as to whether the properties identified in the resolution are in need of redevelopment pursuant to the LRHL. (See Resolution in Appendix A.)

Section 6b(4) of the LRHL also requires the Planning Board to hold a hearing on this matter prior to recommending that the delineated area, or any part thereof, be determined or not determined a redevelopment area by the governing body. After obtaining the Planning Board's recommendation, the governing body may adopt a resolution determining that the delineated area, or any part thereof, is a redevelopment area (Section 6b(5) of the LRHL). This report serves as the statement setting forth the basis for the investigation of an area in need of redevelopment, as required under the LRHL.

Before presenting the study area investigation and parcel level analysis, it is important to note that the determination of need presented in this analysis is only the first step of the redevelopment process and does not provide guidance with respect to the planning, development or redevelopment of the project area. Section 40A:12A-7 of the LRHL describes the tool (the redevelopment plan), which specifies how the redevelopment should be planned, in addition to the process through which such a plan is prepared.



A redevelopment plan, which may supersede the zoning of an area or serve as an overlay thereto, specifies the following:

Relationship of the project area to local objectives as to appropriate land uses, density of population, improved traffic and public transportation, public utilities, recreational and community facilities and other public improvements.

Proposed land uses and building requirements in the project area.

Adequate provision for the temporary and permanent relocation, as necessary, of residents in the project area, including an estimate of the extent to which decent, safe and sanitary dwelling units affordable to displaced residents will be available to them in the existing housing market.

An identification of any property within the redevelopment area which is proposed to be acquired in accordance with the redevelopment plan. (Note: not every property in a redevelopment area must be acquired and, in fact, none may be acquired; the redevelopment plan can specify buildings or uses to remain in the redevelopment area and to be incorporated into the future design and development of the area).

Any significant relationship of the redevelopment plan to the master plan of contiguous municipalities, the master plan of the county, and the State Development and Redevelopment Plan.

This report and investigation are aimed only at determining whether the Study Area meets the statutory criteria to be identified as an Area in Need of Redevelopment and therefore does not contain any of the specific planning guidance contained in a redevelopment plan.

### Criteria for Redevelopment Area Determination

Section 5 of the LRHL outlines the following criteria that were considered in evaluating the Princeton Junction study area. An area may be determined to be In Need of Redevelopment if, after investigation, notice and hearing, the governing body of the municipality concludes by resolution that any one of the following relevant conditions is found:

- a) The generality of buildings are substandard, unsafe, unsanitary, dilapidated, or obsolescent, or possess any of such characteristics, or are so lacking in light, air, or space, as to be conducive to unwholesome living or working conditions.
- b) The discontinuance of the use of buildings previously used for commercial, manufacturing, or industrial purposes; the abandonment of such buildings; or the same being allowed to fall into so great a state of disrepair as to be untenantable.



- c) Land that is owned by the municipality, the county, a local housing authority, redevelopment agency or entity, or unimproved vacant land that has remained so for a period of ten years prior to the adoption of the resolution, and that by reason of its location, remoteness, lack of means of access to developed sections or portions of the municipality, or topography, or nature of the soil, is not likely to be developed through the instrumentality of private capital.
- d) Areas with buildings or improvements which, by reason of dilapidation, obsolescence, overcrowding, faulty arrangement or design, lack of ventilation, light and sanitary facilities, excessive land coverage, deleterious land use or obsolete layout, or any combination of these or other factors, are detrimental to the safety, health, morals or welfare of the community.
- e) A growing lack or total lack of proper utilization of areas caused by the condition of the title, diverse ownership of the real property therein or other conditions, resulting in a stagnant or not fully productive condition of the lands potentially serving useful and valuable for contributing to and serving the public health, safety and welfare.
  - f) Areas, in excess of five contiguous acres, whereon buildings or improvements have been destroyed, consumed by fire, demolished or altered by the action of storm, fire, cyclone, tornado, earthquake or other casualty in such a way that the aggregate assessed value of the area has been materially depreciated.
  - g) The designation of the delineated area is consistent with smart growth planning principles adopted pursuant to law or regulation.

In addition to the above criteria, Section 3 of the LRHL allows the inclusion of parcels necessary for the effective redevelopment of the area, by stating "a redevelopment area may include land, buildings, or improvements, which of themselves are not detrimental to the health, safety or welfare, but the inclusion of which is found necessary, with or without change in their condition, for the effective redevelopment of the area in which they are a part."

## **DESCRIPTION OF PRINCETON JUNCTION STUDY AREA**

## Overview

The Princeton Junction Study Area is the 350 acre area in West Windsor centered around the Princeton Junction passenger railroad station. The Study Area, shown on Map 1, Princeton Junction Redevelopment Study Area, is bound by Little Bear Brook to the north, the Township Boundary to the east (also consists of the Millstone River), the rail line along part of the southern boundary, all lots in the P, ROM-4, and B-2 zones south of the rail line and, Alexander Road as the western boundary line.



There are sixty-five (65) individual properties within the study area consisting of the following: Block 5, Lots 8.05, 14, 19, 20, 78 Block 6, Lots 6, 8, 9, 10, 11, 12, 14, 16.01, 16.02, 17, 18, 27, 32, 33, 41, 44, 48, 54, 55.01, 57, 60, 64, 65, 66, 67, 68, 69, 70, 76, 78.01, 79.01, 84.01, 84.02, 84.03, 88 Block 6.20, Lots 20, 21, 22, 49, 73, 74, 83 Block 12.04, Lots 2, 10, 17, 18, 25, 26, 27 Block 13, Lots 1, 9, 10, 11, 12, 13 Block 57, Lot 1 Block 59, Lot 1, 2, 3 Block 64, Lot 170.01

The Study Area has historically been used for a mixture of commuter parking lots, offices, retail stores and railroad tracks and appurtenances associated with the main Northeast Corridor Line and the "Dinky" rail service connection to downtown Princeton. The Northeast Corridor Line and the "Dinky" rail line are the two forms of mass transit currently located in the Study Area.

New Jersey Transit operates the Northeast Corridor Line as a commuter rail line traveling between Trenton and New York City. Princeton Junction has historically been a major passenger rail stop in Central Jersey, which was the original impetus of persons and businesses locating in Princeton Junction and later in West Windsor as a whole. With an average of 6,242 passengers daily, this station is currently the third busiest commuter rail stop on the Northeast Corridor<sup>1</sup>.

Also serving regional mass transit needs is the "Dinky" rail service connection. This is a smaller rail service transporting passengers from downtown Princeton to West Windsor's Princeton Junction Train Station.

### Development and Improvements Occurring in the Study Area

West Windsor's growth has been outward from the train station as it evolved from being a rural agrarian community to one of New Jersey's premiere suburban communities. Its first commercial center was focused at Princeton Junction. The suburban community that grew around it still regards this area as its town center. Yet, West Windsor has not seen this area evolve into the kind of mature downtown with the strong sense of place commonly found in Northern New Jersey railroad suburbs. This is partially due to the fact that West Windsor's overall suburban development is a fairly recent phenomenon and partially due to impediments to logical development at this vital point in Central Jersey.

The Study Area has been the focus of interest and decisions in recent years at the municipal, State and regional levels aimed at fostering the next stage of Princeton Junction's development. The area generally surrounding the Princeton Junction Train Station is considered one of the fastest growing areas of the Township, in fact, the Princeton Junction area is entering into a new era as a center of growth as exemplified by the Estates at Princeton Junction residential development and proposals centering on emphasizing Princeton Junction as a village area.

<sup>&</sup>lt;sup>1</sup> Phonecall with Ken Hitchner of New Jersey Transit, November 2004.

Princeton Junction Redevelopment Area Determination of Need Township of West Windsor



The Estates at Princeton Junction, an 1,165 unit planned residential development, is currently under construction and partially occupied on 292 acres west of the Train Station, between Bear Brook Road and the rail line. This development will place an excess of 2,000 persons in close proximity to the train station. In addition to this residential development, there are nonresidential developments approved but unbuilt in the Study Area.

There are numerous changes to the circulation in the Princeton Junction Study Area in various stages of planning and implementation. Each proposal strives to decrease the dependence on the automobile by providing increased and safer opportunities for pedestrian and bicycle mobility.

Alexander Road Bridge Replacement. This proposal, currently in the implementation stage, will replace the existing aging two-lane bridge which has no pedestrian or bicycle access. This bridge is currently a significant traffic choking point as it is one of the few places to cross the railroad tracks. The bridge will be enlarged to include two vehicular travel lanes, sidewalks and a bike lane, and additional road improvements will take place south of the bridge.

**Millstone Bypass**. This proposal, as West Windsor conceives of it, would provide additional east-west circulation, bypassing the Penns Neck area of the Township with a new two lane roadway starting at the railroad bridge at the base of Washington Road, traveling to the north side of the Sarnoff site, crossing Route 1 just south of Harrison Street. An alternative alignment was proposed by the project's Environmental Assessment. Nevertheless, the Township required in the approval of the future Sarnoff Campus development that a future bypass road be built based on the Township's Circulation Plan.

**Vaughn Drive Extension**. Vaughn Drive is currently a local road serving as access to the Princeton Junction Train Station. The road begins as two lanes at its intersection with Alexander Road but becomes parking area access drives before connecting to Station Drive. The proposal would realign and extend Vaughn Drive as a Township owned through road and would provide another connection between Alexander Road and the future Washington Road.

**Route 571 Road, Bicycle and Pedestrian Improvements**. Route 571 through Princeton Junction is a two lane road in need of improvements for circulation and aesthetic reasons. It serves as the gateway to Princeton Junction and is one of the principal roadways used to access the Train Station. In addition, due primarily to its proximity to the Train Station, the road is often used by pedestrians and bicyclists, despite that it has unsatisfactory conditions for these transportation modes. The Township is working closely with Mercer County to improve vehicular pedestrian and bicycle conditions on Route 571 through Princeton Junction and to influencing the final land use character on the east side of the Train Station.

**Bus Rapid Transit**. Through the Delaware Valley Regional Transportation Commission (DVRPC) Central New Jersey Transportation Forum (CNJTF), Bus Rapid Transit has been proposed to alleviate vehicular traffic in the Township and surrounding area. This proposal, which is supported by the Township is a form of mass transportation involving dedicated right-of-ways for bus use, with ability for conversion to light rail, if feasible. The Bus Rapid Transit line is proposed to serve the Route 1 employment centers in West Windsor, Princeton Junction Train Station, downtown Princeton, and the greater surrounding area consisting of Mercer County and portions of Middlesex County and Bucks County, Pennsylvania.



### Existing Land Use in the Study Area

Despite being located at an important point in Central Jersey, only 61.5% of the properties (excluding streets) within the Study Area can be considered improved. Map 2, Aerial Photograph of the Princeton Junction Study Area and its surroundings, shows the built-up nature of this section of West Windsor except for the Study Area around the Train Station. Of the area's 65 parcels, only 40 parcels are improved properties while the remaining 25 parcels consist of vacant lots, parking areas or properties related to the operation of the railroad. As the aerial photograph of the Study Area shows only 114 acres or 33% of the study area are occupied by buildings. The total impervious area of surface parking amounts to 27.5 acres consisting of eleven lots on both sides of the railroad station occupied by 3635 parking spaces owned by New Jersey Transit, the West Windsor Parking Authority and private entities.

Map 3 showing lot ownership indicates that 109.15 acres are in municipal, public ownership or railroad ownership and 240.85 acres are in private ownership. The fact that approximately 31% of the Study Area is in public land or railroad (largely AMTRAK parking area) ownership points to the prospect redevelopment of a critical portion of this Study Area could proceed in its initial phases without costly or disruptive relocation.

The Study Area has demonstrated market potential for new development. The Study Area saw construction late in the 1990's of several new Class A corporate office buildings at the intersection of Alexander Road and Vaughn Drive. Mack/Cali has received approval to build Princeton Junction Metro Office Park II, a 97,024 square foot Class A office building on Block 57, Lot 79.01, located next to its companion building on Vaughn Drive. The Sarnoff Corporation, part of whose lands lie within the Study Area, received General Development Plan approval to build 1,860,000 square feet of corporate office and research facilities along with a 340,000 square foot hotel and 60,000 square feet of retail and child care facilities.

There has been no retail development built in Princeton Junction's commercial zones east of the railroad within recent years. However, Block 6.20, Lot 21, at the southwest corner of Wallace Road and Princeton Hightstown Road, was recently approved for a 3,650 square foot PNC bank and will include a gateway feature announcing one's arrival in the commercial area of Princeton Junction. In addition, across Princeton Hightstown Road, Block 12.04, Lots 10 and 14 has been subject to multiple applications for development. Each application proposed the removal of the existing auto repair structure and derelict vehicles and replacement with a pharmacy, refurbishing of the existing adjacent strip center and the addition of landscaping features and sidewalks. Another new bank and office building application is under study by the Planning Board for Block 12.04, Lot 2 at the corner of Sherbrook Drive and Princeton Hightstown Road.



Ownership	Area (acres)	Block and Lot
Township Parking Authority	10.7	Block 6, Lots 16.02, 69 & 70
Township Other	12.78	Block 6, Lots 17, 18, 84.01, 32; Block 59, Lots 1 & 2; Block 5, Lot 22
Railroad	57.3	Block 5, Lot 14; Block 6, Lots 6, 14, 27, 66, 67, 68 and Block 59, Lot 3
New Jersey Transit	28.37	Block 6, Lots 18, 33, 44, 65, 88; Block 57, Lot 1
Private	240.85	

## Table 1 Princeton Junction Study Area Ownership

As shown on Map 4, Existing Land Uses, the dominant land uses in the Redevelopment Study Area are undeveloped land, public and railroad lands comprising 67.8 percent of the Study Area. Office is the predominant developed use with light industrial uses, second in terms of land area.

Table 2. Existing Land Use Character							
Land Use Type	Total Acres	Number of Parcels	Percent of Total Acreage (Rounded)				
Residential	4.14	6	1.18%				
Retail	25.72	15	7.3%				
Office	49.51	11	14%				
Industrial	33.27	4	9.5%				
Public / Railroad	109.15	22	31.2%				
Vacant / Open Space	128.21	7	36.6%				

Table 2. Existing Land Use Character

### **Zoning Characteristics in the Study Area**

Map 5, Existing Zoning, shows that the sixty five (65) lots in the Study Area are located in six nonresidential zones: B-2 Business District (neighborhood center), P Business District, R & D



Research and Development District, ROM-1 Research Office Limited Manufacturing District, ROM-2 Research Office Limited Manufacturing District, and ROM-4 Research Office Limited Manufacturing District.

B-2	Block 5, Lots 14, 19, 20 Block 6.20, Lots 21, 22, 49, 73, 74, 83, Block 12.04, Lots 10, 17, 25
Р	Block 6, Lots 27, 67, 68, 69, 70 Block 12.04, Lots 2, 18, 26, 27 Block 59, Lots 1, 3
R & D	Block 5, Lot 8.05
ROM-1	Block 5, Lot 78 Block 6, Lots 8, 48, 54, 55.01, 76 Block 13, Lots 1, 9, 10, 11, 12, 13
ROM-2	Block 6, Lots 6, 9, 10, 12, 14, 16.01, 16.02, 17, 18, 32, 33, 41, 44, 57, 64, 65, 66, 79.01, 84.01, 84.02, 84.03, 88 Block 57, Lot 1
ROM-4	Block 6.20, Lot 20 Block 64, Lot 170.01

### B-2 Business District (neighborhood center)

Permitted uses:

- Stores and shops for the conduct of any retail business, excluding drive-in establishments.
- Personal service establishments (e.g., a tailor, barbershop or beauty salon.)
- Offices for professional services (e.g., physicians, lawyers or architects); commercial offices (e.g., realtors or travel agencies); and offices incidental to uses permitted in this subsection.
- Restaurants and neighborhood taverns, excluding drive-in and curb service establishments.
- Repair and servicing, indoor only, of any article for sale which is permitted in this district.
- Attended laundry and retail dry-cleaning services, not including bulk processing on or from other premises.
- Copy centers and newspaper offices.
- Planned commercial development

Conditional uses:

- Living and/or sleeping accommodations for one household in conjunction with a permitted use
- Public utilities, substations, electric and gas facilities
- Fast-food operations



- Motion-picture theaters and/or theaters for the performing arts
- Motor vehicle service stations and motor vehicle commercial garages
- Hotel/motel
- A planned commercial development providing for a community-scale retail convenience center

### Floor Area Ratio:

- Planned Commercial Development:
  - One story buildings: .20
  - Multistory buildings: .25
  - All other permitted uses:
    - One story buildings: .18
    - Multistory buildings: .20

#### P Business District

#### Permitted uses:

- Offices for professional, financial and administrative activities, including sale of products customarily incidental to the uses permitted in this subsection, such as post office and utility offices.
- All farm and agricultural uses permitted in residence districts

### Conditional uses:

• None

### Floor Area Ratio:

- One story buildings: .18
- Multistory buildings: .23

### R & D Research and Development District

Permitted uses:

- Mixed used planned developments as set forth in the ROM-1 District, provided that no less than 30% of the floor area be low traffic-generating uses
- Outdoor athletic facilities open to the general public at no charge.

#### Conditional uses:

- Transmission lines, transmitting and receiving antennae or aerials
- Public utilities (e.g., electric, gas, telephone, water, sewer, etc.) substation, electric and gas facilities
- Billboards

#### Floor Area Ratio:

• .21



## ROM-1 Research Office Limited Manufacturing District

Permitted uses:

- Research, testing, analytical and product development laboratories and pilot plant facilities not involving the manufacturing, sale, processing, warehousing, distribution or fabrication of material, products or goods, except as incidental to the principal permitted uses.
- General, corporate, administrative and professional offices.
- Data processing and computer centers.
- Limited manufacturing associated with such specialty industry groupings as agriculture, aerospace, computers, telecommunications, instrumentation, biomedical, medical, pharmaceutical and electronics.
- All farm and agricultural uses permitted in residential districts
- Accessory uses and accessory buildings on the same lot and within the same zoning district with and customarily incidental to any of the permitted principal uses, which may include but shall not be limited to:
  - A restaurant or cafeteria primarily for supplying meals only to employees and guests of the principal use; and newsstand, post office, automated banking facilities and similar conveniences serving primarily employees and guests of the principal use, provided that there shall be no external evidence of such use, with the exception of directional signage.
  - In-service training schools for employees.
  - Custodial living quarters.
  - Indoor and outdoor recreation facilities, provided that all such accessory buildings and uses shall be planned as an integral part of the principal use development.
  - Overnight lodgings for visitors to any permitted principal uses, provided that such facilities are not open to the general public.
  - Assembly halls for meetings incidental to the business of the principal use.
  - Maintenance, utility and storage facilities incidental to the principal use.
  - Sale of products incidental or accessory to the principal use.
  - Warehouse facilities and wholesale storage
  - Branch banks, provided that they are located within the principal building housing the offices of a banking organization or financial institution.
  - Helistop
- Building structures and uses owned and operated by the Township of West Windsor.
- Mixed use planned development
  - All those permitted and accessory uses within the ROM-1 District
  - Research and business development incubator facilities, providing flexible designed spaces that can accommodate shared administrative, laboratory, computer and related research support services, including limited manufacturing facilities.
  - Conference center.
  - Hotel.
  - Business support uses primarily intended to service the mixed use park tenant needs, to include but not be limited to health clubs, child-care facilities, convenience retail, professional offices and service uses, branch banks (excluding drive-through facilities),



restaurants, package shipment collection points, business libraries, travel agencies, recreational facilities and similarly related activities.

- Affordable housing as an integral part of a mixed use planned development
- Veterinary clinics

Conditional uses:

- Transmission lines, transmitting and receiving antennae or aerials
- Public utilities (e.g., electric, gas, telephone, water, sewer, etc.) substation, electric and gas facilities
- Billboards

Floor Area Ratio:

- One story buildings: .22
- Multistory buildings: .30

#### ROM-2 Research Office Limited Manufacturing District

Permitted uses:

- Research, testing, analytical and product development laboratories not involving the manufacturing, sale, processing, warehousing, distribution or fabrication of material, products or goods, except as incidental to the principal permitted uses.
- General, corporate, administrative and professional offices.
- Computer centers.
- Limited manufacturing.
- Publishing houses and commercial printing plants.
- Research offices and limited manufacturing park developments
- All farm and agricultural uses permitted in residential districts
- Accessory uses and accessory buildings on the same lot and within the same zoning district with and customarily incidental to any of the permitted principal uses, which may include but shall not be limited to:
  - A restaurant or cafeteria primarily for supplying meals only to employees and guests of the principal use.
  - In-service training schools for employees.
  - Custodial living quarters.
  - Indoor and outdoor recreation facilities, provided that all such accessory buildings and uses shall be planned as an integral part of the principal use development.
  - Assembly halls for meetings incidental to the business of the principal use.
- Building structures and uses owned or operated by the Township of West Windsor for municipal purposes.
- Conversion of existing residential structures to office uses
- Veterinary clinics in existence as of January 1, 2000

Conditional uses:

• Transmission lines, transmitting and receiving antennae or aerials



- Public utilities (e.g., electric, gas, telephone, water, sewer, etc.) substation, electric and gas facilities
- Hotel/motel
- Warehouse and wholesale storage facilities
- Nursing homes

## Floor Area Ratio:

- Conversion of existing residences to office uses: .08
- Primarily Research/Office Uses:
  - One-story buildings: .22
  - Multistory buildings: .30
- Primarily Manufacturing/Warehousing Uses and Nursing Homes:
  - One-story buildings: .30
  - Multistory buildings: 40

## ROM-4 Research Office Limited Manufacturing District

Permitted uses:

- Research, testing, analytical and product development laboratories not involving the manufacturing, sale, processing, warehousing, distribution or fabrication of material, products or goods, except as incidental to the principal permitted uses.
- General, corporate, administrative and professional offices.
- Computer centers.
- All farm and agricultural uses permitted in residential districts
- Accessory uses and accessory buildings on the same lot and within the same zoning district with and customarily incidental to any of the permitted principal uses, which may include but may not be limited to:
  - A restaurant or cafeteria primarily for supplying meals only to employees and guests of the principal use.
  - In-service training schools for employees.
  - Custodial living quarters.
  - Indoor and outdoor recreation facilities, provided that all such accessory buildings and uses shall be planned as an integral part of the principal use development.
  - Assembly halls for meetings incidental to the business of the principal use.
  - Maintenance, utility and storage facilities incidental to the principal use, provided that they are in fully enclosed buildings.
- Building structures and uses owned or operated by the Township of West Windsor.
- Limited manufacturing.

Conditional uses:

- Transmission lines, transmitting and receiving antennae or aerials
- Public utilities (e.g., electric, gas, telephone, water, sewer, etc.) substation, electric and gas facilities



Floor Area Ratio:

- One story buildings: .22
- Multistory buildings: .30`

#### **Development Potential in the Study Area**

Another measure of the wide discrepancy between the economic potential of the Study Area and the actual use of land area can be understood by an assessment of its development potential under current zoning. If the maximum floor area ratios permitted in each zone were applied to the current land area occupied by the parking areas in the Study Area, it would have the potential to generate 93,375 square feet of office floor area and 722,057 square feet of research or light industrial floor area.

#### **Environmental** Characteristics

There is a limited amount of environmental constraints located in the Study Area as illustrated by Map 6 titled Environmental Constraints. Wetlands and flood plains are located along the northern and western boundary and shown in the Master Plan as proposed Greenbelt. Isolated wetland areas have interfered with the expansion of parking areas adjacent to the railroad.

The area surrounding the Train Station contains a disproportionate amount of environmental contamination compared to the rest of the Township. The Study Area contains three contaminated sites as identified by the Township Health Division and various other suspected or potential contaminated sites. IN 1996, New Jersey Transit acquired the two acre parcel consisting of Block 6, Lots 18 and 33, which is adjacent to the 7.4 acre parcel owned by the Township and currently leased as a compost station (Block 6, Lots 17 and 32). When substantial contamination was found on the site, litigation was instituted by New Jersey Transit against the former owners (Princeton Research Lands) who then joined West Windsor Township as a defendant, claiming that contamination was due to the use of the property as a municipal landfill. Ultimately, a Consent Order was entered in July 2001 whereby West Windsor acquired title to Block 6, Lots 18 and 33 but was obligated to undertake environmental remediation of the site. As a result, a large area west of the train station between Alexander Road and the southbound station platform has been determined to be contaminated and in need of remediation. See

## **RELEVANT PLANNING STUDIES**

#### 2001 Master Plan

The 2001 Master Plan recognizes Princeton Junction as a unique area in the Township and discusses issues and makes recommendations particular to the area. However, the area indicated as Princeton Junction in the Master Plan has a different boundary than that the Study Area. The area shown in the Master Plan includes much of the residential neighborhoods south of the Study Area and excludes much of the land in the northeast corner of the Study Area (north of the



railroad and east of Route 571); in addition, the Master Plan shows considerably more land west of Alexander Road, such as the Estates at Princeton Junction.

The Master Plan includes the following planning goals and objectives for the Princeton Junction Area:

- Develop a center in Princeton Junction to enhance the community identity and pride and to serve as a commercial, civic and cultural focal point that can integrate the diverse needs of various residential neighborhoods, local commuters and employees.
- Protect and enhance the quality of life of the existing residential neighborhoods in the Princeton Junction study area.
- Develop multimodal transportation solutions to deal with peak hour traffic congestion.
- Improve the circulation connections of all modes of travel within the center and from the center area to key community points like Community Park.

The Master Plan proposes zoning changes in the Study Area as part of the overall Township Land Use Plan. The area bound by Princeton Hightstown Road and Washington Road is proposed to be rezoned to B-2 Neighborhood Center Business and POR-1 Professional Office/Residential. Also proposed as POR-1 is a portion of the area bound by Bear Brook Road, Old Bear Brook Road and Alexander Road; in addition, this proposed POR-1 designation extends south of Old Bear Brook Road to include three additional properties. Lastly, the area south of Old Bear Brook Road and east of the Estates at Princeton Junction is proposed to be rezoned RO-2 Research Office.

The Circulation Element of the Master Plan indicates many proposed transportation improvements to the area:

- Program B (2002-2007)
  - Intersection improvement at Vaughn Drive and Alexander Road
  - Extension of Vaughn Drive to Princeton Hightstown Road
  - Intersection improvement at Wallace Road/Post Road and Alexander Road
- Program C (2008-2012)
  - Improvement of Alexander Road south of Vaughn Drive, including the Alexander Road Bridge
  - Intersection Improvement at Alexander Road and Wallace Road (northeast of Alexander Road Bridge)
  - Construction of the Millstone Bypass
  - Intersection Improvement at Cranbury Road and Princeton Hightstown Road
  - Intersection Improvement at Alexander Road and Princeton Hightstown Road
  - Improvement of northern section of Princeton Hightstown Road to Windsor Drive



- Program D (2013-2017)
  - None
- Program E (2018 and Beyond)
- Improvement of Cranbury Road

## 1998 Princeton Junction Village Center Plan

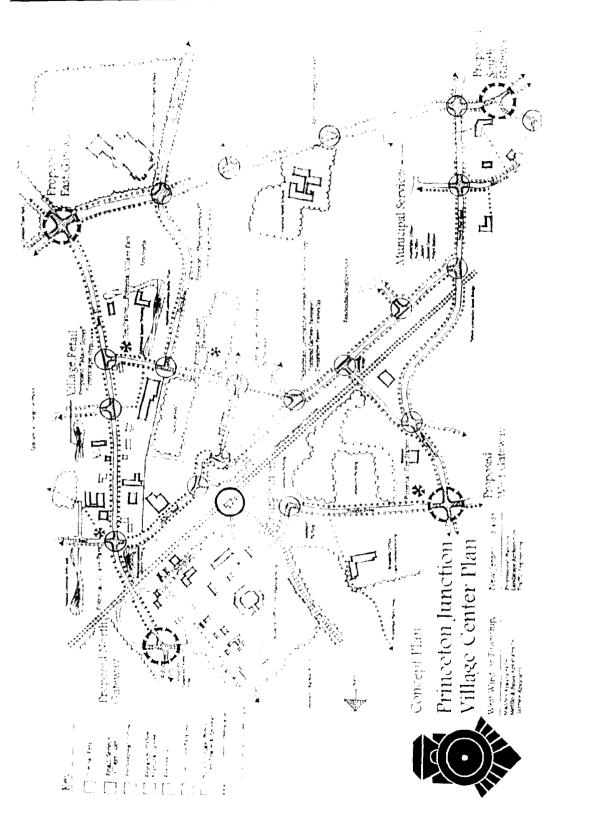
The 1998 Princeton Junction Village Center Plan was developed in concert with a Petition to the New Jersey Office of State Planning (now known as the New Jersey Office of Smart Growth) for Center Designation of the Princeton Junction area. The Village Center Plan includes a series of recommendations, in which the principal policy is to "preserve the moderate scale development character of the existing center while providing opportunities for public and private actions that enhance and improve the area.<sup>2</sup>" The Village Center Plan includes a concept plan and eight Master Plan Goals<sup>3</sup>:

- Integrate the existing retail business center, municipal services center, train station, and commuter parking lots, office uses, vehicular routes and residential neighborhoods into a community scaled Village Center emphasizing safe and convenient pedestrian oriented circulation, and complimentary street furnishing, landscape and architectural design guidelines.
- Encourage a mix of complimentary commercial, residential, open space and public service uses within reasonable walking distance of one another to conveniently serve the residents and employees of the area and encourage travel by bicycle and foot, as well as car.
- Create "gateways" to define the Village Center and create a sense of place in combination with the circulation, street furnishing, and landscape improvements.
- Promote the redevelopment over time of new, moderately scaled commercial and office structures with a consistent architectural and site design theme.
- Ensure the preservation of important natural resources, such as the Acme Woods, the pond at Wallace Circle, and the greenbelt.
- Preserve established residential neighborhoods within and surrounding the Village Center, allowing for compatible infill residential development, as appropriate.
- Provide for road and bridge improvements to support rather than discourage pedestrian movement.
- Create a village-scaled center plan consistent with center designation criteria of the Office of State Planning.

<sup>&</sup>lt;sup>2</sup> 1998 Princeton Junction Village Center Plan, page 2.

<sup>&</sup>lt;sup>3</sup> 1998 Princeton Junction Village Center Plan, page 14.







### Princeton Junction Station Area Vision Plan

New Jersey Transit has recently completed a Vision Plan of the Princeton Junction Train Station area. This Vision Plan illustrates the enormous latent development and place-making potential at this focal location in Central Jersey. It shows how the combination of circulation improvements for vehicular, pedestrian, bicycle and mass transit together with a more logical development scheme using structured parking, rather than the acres of surface parking that dominates this area, can transform this underperforming area into a place of arrival to West Windsor and a vibrant mixed use core with residential neighborhoods for young professionals, active seniors, and empty nestors.

Specifically, the plan calls for construction of the Bus Rapid Transit line with a staging area adjacent to the Princeton Junction train station, extension of Vaughn Drive, development of a Town Square and a moderately scaled downtown with a "main street" theme of retail, hotel, residential units, parkland, pedestrian and bicycle connections through the station area, and structured parking that would increase the total amount of parking spaces.

### Relationship to the State Development and Redevelopment Plan

The 2004 Preliminary State Development and Redevelopment Plan (Preliminary Plan) Policy Maps designate the Study Area as the Suburban Planning Area (PA 2), which is one of the "Smart Growth Planning Areas" designed to accommodate future growth. In addition, the 2001 State Development and Redevelopment Plan (State Plan), which in this respect continues to be applicable despite the existence of the Preliminary Plan, identifies Princeton Junction as a Proposed Village. This designation is a result of the previous petition for Center designation that was concurrent with the 1998 Princeton Junction Village Center Plan. Princeton Junction never received center designation due to the fact that the Office of State Planning and the Township were unable to come to an agreement on implementation of the plan.

# AREA EVALUATION FOR CONFORMITY WITH REQUIRED REDEVELOPMENT CRITERIA

### **Study Approach**

An analysis of the Study Area's existing land uses, site layout and physical characteristics was conducted using tax records, physical inspection of the area, review of aerial photographs, Master Plan studies and maps and other municipal records.

### **Study Conclusions and Recommendation**

It is recommended the West Windsor Planning Board and Township Council determine that the entire Princeton Junction Study Area is an area in need of redevelopment based on the following findings:



- Criteria H. can be applied to the entire Redevelopment Area as a whole. It states, "The designation of the delineated area is consistent with smart growth planning principles adopted pursuant to law or regulation." The New Jersey Office of Smart Growth website lists the following as smart growth principles:
  - mixed land uses
  - compact, clustered community design
  - range of housing choice and opportunity
  - walkable neighborhoods
  - distinctive, attractive communities offering a sense of place
  - open space, farmland, and scenic resource preservation
  - future development strengthened and directed to existing communities using existing infrastructure
  - transportation option variety

The Study Area, as currently developed, provides for none of the applicable principles, with the exception of transportation option variety. All of the properties in the proposed redevelopment area potentially meet the smart growth principal embodied in Criteria H in that they are all within the influence area of the Princeton Junction train station and therefore are appropriately situated for redevelopment as a future Transit Village, which is one of the primary smart growth implementation techniques emphasized and supported by the State Planning Commission and other State agencies such as the New Jersey Department of Transportation and New Jersey Transit. Criteria H is, however, a new and untested addition to the criteria in the LRHL. More reliance is therefore placed in this study on the other criteria in finding support for an area in need of redevelopment designation since approximately half of the properties in the study area meet one or more of the statutory criteria other than Criteria H.

As specified below, slightly over half (51%) or 178.97 acres in the Study Area meet one or more of the statutory criteria, other than Criteria H, needed to make an area in need of redevelopment determination.

Only 11 of the 65 properties in the Study Area exhibit none of the statutory criteria except for Criteria H. On the east side of the railroad, four parcels amounting to 20.38 acres possess none of the conditions necessary to support the other statutory criteria for redevelopment. They include:

- The main line of the railroad (B5, L14)
- The former Lucar Heardware Site (B6.20, L21) now in construction for a PNC Branch Bank
- Sovereign Bank (B6.20, L83)
- Weichert Realtors (B12.04, L26)



Block 6, Lot 68, the access area to the train station on Wallace Road, technically meets Criteria "C" and "E" but because of its environmentally sensitive condition redevelopment changes to this parcel are unlikely.

On the west side of the railroad, seven parcels amounting to 161.57 acres do not possess conditions meeting redevelopment statutory criteria other than Criteria H.

- Sarnoff (Block 5, Lot 8.05)
- The railroad main line (B6, L17)
- Greenbelt parcel (B6, L84.01)
- Four existing or approved office development parcels (B6, L78.01, 79.01, 84.03, 16.01)

There may be some consideration given to excluding from the designated area the 35.8 acre area consisting mainly of new Class A office buildings around the intersection of Vaughn Drive and Alexander Road. However, since Vaughn Drive will play such a critical part of the structure of the Study Area's future redevelopment, it is recommended this area remain in the proposed redevelopment area so that West Windsor can retain all improvement options it may need in this critical corridor.

- ➤ 16.88 acres consisting of three properties exhibit the statutory condition under the "B" criteria due to a discontinued use on the property. These three properties also meet other statutory criteria.
- 61.24 acres or 17.5 percent of the Study Area exhibits conditions meeting Criteria "C". The majority of land meeting Criteria "C" does so because of an unimproved condition being without a building for a period of ten years or more. All parking areas exhibit this condition. 14.65 acres meet Criteria "C" because of known or suspected contamination.
- 97.92 acres or 28 percent of the Study Area exhibit the statutory conditions under Criteria "D". The vast majority (77%) of the properties were found to possess deteriorating building conditions, outdated or obsolete building design, poor site maintenance or poorly designed vehicular circulation or parking arrangements. Six properties totaling 6.94 acres meet Criteria "D" because the building is in excess of 50 years of age and therefore likely to possess conditions of obsolescence, obsolete layout, outdated facilities or faulty arrangement or design.

Five properties totaling 15.14 acres were considered meeting Criteria "D" conditions because they are nonconforming uses.

257.42 acres or (73.5%) of the Study Area exhibits conditions meeting the "E" criteria for an area in need of redevelopment designation. The majority of these properties comprising 241.7 acres exhibit a growing lack or total lack of utilization either because they are parking areas, public land or are not in a fully productive condition considering the economic potential of this prime Central Jersey location.



The Study Area seems especially underutilized considering the commonly-held Smart Growth planning policy that asserts mixed use and increased residential density are most appropriate within walking distance of public transit, especially of the quality of existing and proposed service in Princeton Junction. 41.36 acres meet the "E" Criteria because they will be affected by either the extension of Vaughn Drive or the improvement of Princeton Hightstown Road. All or a portion of these properties are essential to implementing these vital circulation plan improvements. The impact of right-of-way acquisitions will, in some cases, necessitate a total taking of these properties or will substantially affect existing on-site circulation and parking arrangements.

Appendix C provides an evaluation of the redevelopment statutory criteria for each property in the Study Area.

## **APPENDIX** A

## AUTHORIZATION RESOLUTION ADOPTED BY TOWNSHIP COUNCIL

2004-R096

#### RESOLUTION AUTHORIZING THE WEST WINDSOR TOWNSHIP PLANNING BOARD TO UNDERTAKE A PRELIMINARY INVESTIGATION FOR REDEVELOPMENT OF THE PRINCETON JUNCTION TRAIN STATION AREA

- WHEREAS, the Local Redevelopment and Housing Law, N.J.S.A. 40A:12A-1 et seq. provides a mechanism to empower and assist local governments in efforts to promote programs of redevelopment; and
- WHEREAS, the Local Redevelopment and Housing Law sets forth a specific procedure for establishing an area in need of redevelopment; and
- WHEREAS, pursuant to N.J.S.A. 40A:12A-6, prior to the governing body making a determination as to whether a particular study area qualifies as an area in need of redevelopment, the governing body must authorize the Planning Board, by Resolution, to undertake a preliminary investigation to determine whether the area meets the criteria of an area in need of redevelopment as set forth in N.J.S.A. 40A:12A-5; and
- WHEREAS, the Township of West Windsor wishes to direct the Planning Board to undertake a preliminary investigation to determine whether the proposed study area surrounding the Princeton Junction Train Station, as described in the attached boundary map, and consisting of Block 5, Lots 8.05, 14, 19, 20, 72 and 78 and Block 6, Lots 6, 8, 9, 10, 11, 12, 14, 16.01, 16.02, 17, 18, 27, 32, 33, 41, 44, 48, 54, 55.01, 57, 60, 64-70, 76, 79.01, 84.01, 84.02, 84.03 and 88 and Block 6.20, Lots 20-22, 49, 73, 74 and 83 and Block 12.04, Lots 2, 10, 17, 18, 25, 26 and 27 and Block 13, Lots 1, 9-13 and Block 57, Lot 1 and Block 59, Lots 1-3 and Block 64, Lot 170.01 qualifies as an area in need of redevelopment pursuant to N.J.S.A. 40A:12A-5.
- NOW, THEREFORE BE IT RESOLVED, by the Township Council of the Township of West Windsor that the West Windsor Township Planning Board is hereby directed to conduct the necessary preliminary investigation, including the holding of a public hearing, to determine whether the study area is or is not an area in need of redevelopment under the criteria set forth in N.J.S.A. 40A:12A-1 et seq.
- BE IT FURTHER RESOLVED that the Planning Board shall submit its findings and recommendations to the Mayor and Township Council in the form of a Resolution with supporting documentation.

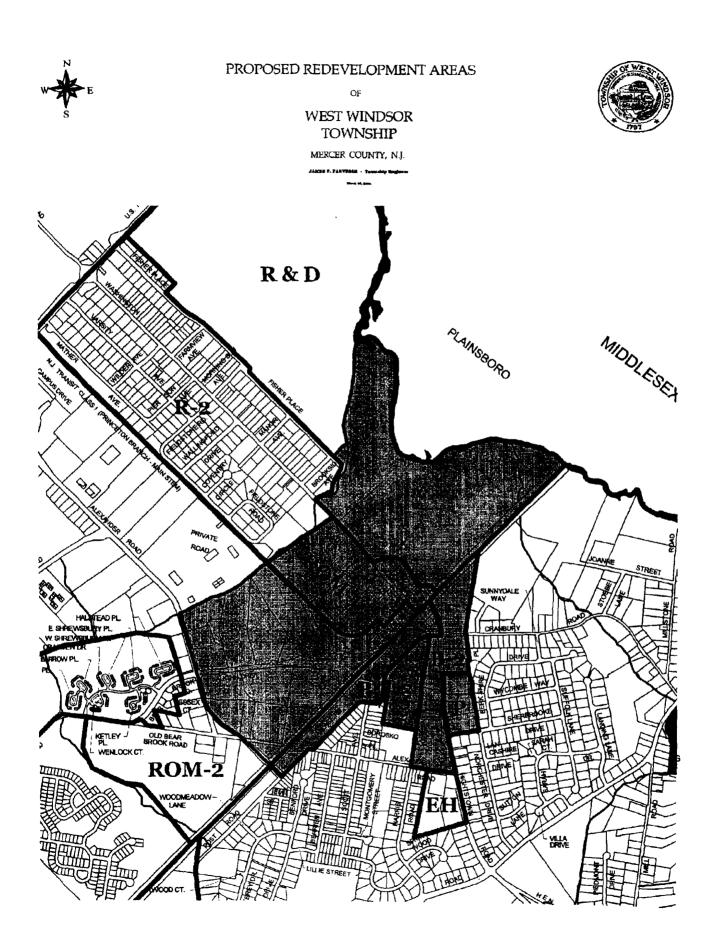
Adopted: April 12, 2004

#### CERTIFICATION

I hereby certify that the above Resolution was adopted by the West Windsor Township Council at its meeting held on  $12^{th}$  day of April 2004.

Sharon Young Township Clerk

Township Clerk West Windsor Township



. . . ..... . .....

## **APPENDIX B**

## SUMMARY OF ENVIRONMENTAL CONSTRAINTS IN THE STUDY AREA



# WEST WINDSOR TOWNSHIP

September 14, 2004

Mr. John A Madden, AICP, P.P. Maser Consulting, P.A. 43-A Newburgh Road, Suite 100 Hackettstown, NJ 07840

#### DEPARTMENT OF HUMAN SERVICES DIVISION OF HEALTH



#### Subject: Health Department File Search, Princeton Junction

Dear Mr. Madden:

As you have requested, the Health Department conducted a review of our files for the properties outlined on the attached map of the area adjacent to the Princeton Junction Train Station. The following listing provides a brief synopsis of the information available for review.

#### Block 5, Lot 8.05; Sarnoff Corporation

This lot is situated on a portion of the land composing the Sarnoff Campus. There are some environmental issues associated with the Sarnoff property, however, we are unclear as to whether they impact this particular lot.

#### Block 5, Lot 19; Pereira Investment Corp

This property is occupied by an abandoned construction project located behind the Ellsworth Shopping Center off of Cranbury Road. Frequent complaints are received concerning the lack of maintenance and unsecured buildings.

#### Block 6, Lot 16.01

An abandoned well was sealed in 2000.

#### Block 6, Lots 17 & 32; Alexander Road, West Windsor Township Compost Station

These properties are owned by West Windsor Township. The land was used as a municipal landfill until 1973. The waste accepted at this site was municipal waste (ID-10) and construction/demolition waste (ID-13.) In 1978 the Township registered the site with NJDEP as a compost facility for vegetative materials. The composting facility continues operation at the present time. The site is currently leased to a licensed operator.

271 CLARKSVILLE ROAD • P.O. BOX 38 • WEST WINDSOR, NEW JERSEY 08550 • (609) 936-8400 • FAX (609) 799-2044 WEBSITE: WWW.WESTWINDSORNJ.ORG E-MAIL: WWT@WESTWINDSORNJ.ORG

#### Block 6, Lot 64; former Princeton Polychrome Press

Currently, an unoccupied commercial building stands on this property. It is the former location of a commercial photolithographic printing facility. During the period of 1961 through 1981 this site was serviced by a septic system which received sanitary waste and an onsite infiltration-percolation lagoon, (100 ft x 100 ft x 10 ft), which received printing process waste water. Both of these structures were abandoned and the property was connected to public sewers. Closure was regulated by NJDEP through a NJPDES DGW Closure/Post Closure permit. This included a requirement for the monitoring of the groundwater at the site for one year to determine any possible impacts upon groundwater quality.

#### Block 6, Lot 66; NJ Transit

A well permit was issued for a potable well in 1996. The well was drilled, however, water quality data was not submitted for final approval.

#### Block 6.20, Lot 22; Acme Shopping Center

Property maintenance issues have been addressed on this property. An abandoned septic tank was sealed in 2003.

#### • Block 6.20, Lot 74; Shell Service Center

A gasoline service station operates at this site. Soil and groundwater has been contaminated at this site via leakage from underground storage tanks and/or piping. A Classification Exemption Area was proposed in 1998 for off-site groundwater contamination on the adjacent shopping center lot, Block 6.20, Lot 22. A Remedial Action Workplan has been submitted to NJDEP and is pending approval.

#### Block 12.04, Lot 27; 55 Princeton Hightstown Road (Office Building)

Property maintenance, housing and nuisance violations have been cited for this location.

#### • Block 13, Lot 9; Princeton Windsor News Service

The property owner is Princeton Windsor News Service. In 1990 underground storage tanks for unleaded gasoline were removed and revealed soil and groundwater contamination. The contamination has been addressed and a "No Further Action Letter and Covenant Not to Sue" was issued by NJDEP in March 2004. In conjunction with this document a Classification Exemption and Well As with any historic landfill, the potential of soil and groundwater contamination exists. Upon closure of this facility, a comprehensive environmental assessment will need to be conducted to evaluate the potential impacts upon the environment. Contamination that may be identified through this investigation will be required to be delineated and remediated in accordance with the applicable regulations and an approved closure plan. The New Jersey Department of Environmental Protection regulates the closure of landfills.

#### Block 6, Lot 27; Sunoco Service Station, 56 Princeton-Hightstown Rd.

-----

This site currently operates as an automobile service and fuel station. Underground storage tanks and/or associated piping have led to soil and groundwater contamination. Remediation is ongoing under the jurisdiction of NJDEP.

#### Block 6, Lot 41

An abandoned well was sealed in 1998.

#### Block 6, Lot 44; 45 Station Drive

This property is owned by New Jersey Transit. April 7, 2004 NJDEP issued an "Unrestricted Use No Further Action Letter and Covenant Not to Sue" for two 275 gallon underground heating oil storage tanks and a surface oil spill which had been removed from the property. An unoccupied house and garage had been located on this property until May of 2003, at which time the house was demolished. The septic and well were abandoned at that time.

#### Block 6, Lot 48

An abandoned well was sealed in 1993.

#### Block 6, Lot 54

An abandoned well is located on this property. Notices to seal the well have been issued, however the exact location of the well has not been identified.

#### Block 6, Lot 55

An abandoned well was sealed in 1993.

Restriction Area was issued for a period of one year due to groundwater contamination.

#### Block 59, Lots1& 2; Board of Education Garage

This property is owned by West Windsor Township. The Board of Education garage is located here. Materials released from underground storage tanks on this property have resulted in soil and groundwater contamination. The investigation and remediation is ongoing under the direction of NJDEP.

Please be advised that the Health Department does not have information in our files for the remainder of the properties located on the attached map.

The above descriptions provide a basic summary of the information available within our files. A thorough review of all available sources of information is recommended to assess the full scope of the environmental issues affecting this area. The Department of Environmental Protection is a valuable resource for further information.

Sincerely,

Jumbuan

Jill M. Swanson Manager, Environmental Health Services

c. Robert Hary, Director of Health and Human Services Samuel Surtees, Manager, Division of Land Use

## **APPENDIX C**

# **REDEVELOPMENT CRITERIA EVALUATION**

## **APPENDIX C**

## REDEVELOPMENT CRITERIA EVALUATION OF PRINCETON JUNCTION STUDY AREA PROPERTIES (WEST OF THE TRAIN STATION)

<u>Bloc</u>	<u>k Lot</u>	<u>Use</u>	<u>Location</u>	<u>Area</u> (acres)	<u>Criteria</u>	<b>Reason for Determination</b>
5	8.05	Undeveloped (Sarnoff)	Washington Road	116.7	Н	Smart growth inconsistency
5	14	Railroad	Washington Road	7.79	E H	Underutilization Smart growth inonsistency
5	8/78	Railroad Utility building	Washington Road	.25	D	No direct access to a public street
		ounding			E	Underutilized due to odd shape
					Н	Smart growth inconsistency
6	6	Dinky right- of-way (public)		10.17	С	Site unimproved with no buildings for more than 10 years; publicly owned
					Н	Smart growth inconsistency
6	8	Washington Office Park	Washington Road	8.49	D	Unsightly façade, little landscaping, outdated building architecture
					E	Underutilization based on substantial parking vacancy
					Н	Smart growth inconsistency
6	9	Good Friends Restaurant	Station Drive	.23	D	Building in excess of 50 years of age (1936) Zoning Use nonconformance, no landscaping, poor property maintenance, inadequate parking, poorly designed parking circulation
					E	Tax delinquency history
					Н	Smart growth inconsistency

<u>Block</u>	<u>Lot</u>	<u>Use</u>	<u>Location</u>	<u>Area</u> (acres)	<u>Criteria</u>	<u>Reason for Determination</u>
6	10	Office	Station Drive	.29	D	Unsightly façade, outdated building architecture
					E	Underutilization
					Н	Smart growth inconsistency
6	11	Parking lot (private)	Station Drive	.46	C	Site unimproved with no building for more than 10 years
					D	Chaotic, poorly designed parking & circulation with dead-end circulation aisles
					Е	Underutilization
					Н	Smart growth inconsistency
6	12	Residence	Station Drive	.19	D	Building in excess of 50 years (1930) Nonconforming use
					E	Underutilization
					Н	Smart growth inconsistency
6	14	Parking lot (public)	Vaughn Drive	13.66	С	Site unimproved with no building for more than 10 years, publicly owned
					E	Underutilization, odd shape, interferes with Master Plan proposal for Vaughn Drive
					Н	Smart growth inconsistency
6	16.01	US Trust	Alexander Road	4.98		N/A
6	16.02	Parking lot (public)	Alexander Road	7.37	С	Site unimproved with no building for more than 10 years, publicly owned
					E	Underutilization

<u>Block</u>	<u>Lot</u>	<u>Use</u>	<u>Location</u>	<u>Area</u> (acres)	<u>Criteria</u>	Reason for Determination
					Н	Smart growth inconsistency
6	17,18,32	Windsor Compost	Alexander Road	7.55	С	Contamination from former municipal landfill, publicly owned
					D	Unsightly, lacks modern amenities
					Е	Underutilization
					Н	Smart growth inconsistency
6	27	Railroad tracks, Train Station Electrical Yard		11.19		N/A
6	33	Parking lot (public)	Alexander Road	10.88	C D	Contamination from former municipal landfill Unimproved with no buildings for more than 10 years; publicly-owned
					E	Poorly designed circulation and parking pattern
						Underutilization
					Н	Smart growth inconsistency
6	41	Residence	Station Drive	.14	D	Building in excess of 50 year (1945), nonconforming use
					Е	Underutilization, undersized property for zone
					Н	Smart growth inconsistency
6	44	Parking lot (public)	Station Drive	.12	C	Site unimproved for more than 10 years, publicly – owned
					D	Poorly designed circulation
			- 3 -			

<u>Block</u>	<u>Lot</u>	<u>Use</u>	<u>Location</u>	<u>Area</u> (acres)	<u>Criteria</u>	<u>Reason for Determination</u>
						and parking pattern
					E	Underutilization, undersized for the zone
					Н	Smart growth inconsistency
6	48	Avante International Technology Inc.	Washington Road	15.05	D	Building in excess of 50 years, unsightly appearance, obsolete, deteriorating conditions, poor site maintenance, poor pedestrian access
					E	Underutilization
					Н	Smart growth inconsistency
6	54	50 Washington Road Office	Washington Road	4.73	D	Building in excess of 50 years; Outmoded building design, deteriorating conditions, truck trailer used for storage
				·	E	Underutilization; odd property shape
					Н	Smart growth inconsistency
6	55.01	Constitution Bank & Washington Square Office	Washington Road	9.26	Н	Smart growth inconsistency
6	57	Dewey's Upholstery Shop	Station Drive	.15	D	Non-conforming use. Deteriorating conditions, poor site maintenance, poorly designed circulation & parking pattern, lack of pedestrian path

<u>Block</u>	<u>Lot</u>	<u>Use</u>	<u>Location</u>	<u>Area</u> (acres)	<u>Criteria</u>	<u>Reason for Determination</u>
					E	Underutilization, history of tax delinquency
					Н	Smart growth inconsistency
6	60	Vacant	Station Drive	0.02	Е	Undersized for the zone
					Н	Smart growth inconsistency
6	64	Former	Alexandria Road	3.70	C	Suspected contamination
	Princeton Polychrome Press			D	Unsightly, deteriorating conditions, lack of maintenance	
					В	Discontinued use
					E	Underutilization, unoccupied
					Н	Smart growth inconsistency
6	65	Railroad R.O.W.		1.32	С	Unimproved for buildings publicly owned
					D	May interfere with Master Plan proposal for Vaughn Drive extension
					Н	Smart growth inconsistency
6	66	Parking lot (public)	Station Drive	5.65	C	Unimproved with building more than 10 yrs., publicly owned
					Ε	Underutilization, may interfere with Master Plan proposal for Vaughn Drive extension
					Н	Smart growth inconsistency
6	76	Office- Industrial Warehouse	Washington Road	1.31	D	Unsightly, deteriorating conditions, outmoded building design, evidence of vandalism

6       78.01       Princeton Metro Office Building       Vaughn Drive       10.21       H       N/A         6       79.01       Vacant approved for 97,000 sf office       Vaughn Drive       10.15       N/A         6       84.01       Greenbelt       Vaughn Drive       4.11       N/A         6       84.01       Greenbelt       Vaughn Drive       4.11       N/A         6       84.02       Association for the advancement of mental health       Alexander Road       2.12       E       Underutilization         6       84.03       Princeton Metro Office       Alexander & Vaughn       4.23       N/A         6       88       Parking lot (public)       Vaughn Drive       14.97       C       Unimproved with no buildings for more than 10 years; publicly owned         13       1       A&D Automotive / Princeton Station Garage       Washington Road       1.17       D       Nonconforming use, unsightly appearance, deteriorating conditions, poor site maintenance, insufficient parking	<u>Block</u>	<u>Lot</u>	<u>Use</u>	<u>Location</u>	Area (acres)	<u>Criteria</u>	<b>Reason for Determination</b>
6       78.01       Princeton Metro Office Building       Vaughn Drive       10.21       H       N/A         6       79.01       Vacant approved for 97,000 sf office       Vaughn Drive       10.15       N/A         6       84.01       Greenbelt       Vaughn Drive       4.11       N/A         6       84.01       Greenbelt       Vaughn Drive       4.11       N/A         6       84.02       Association for the advancement of mental health       Alexander Road       2.12       E       Underutilization         6       84.03       Princeton Metro Office       Alexander & Vaughn       4.23       N/A         6       88       Parking lot (public)       Vaughn Drive       14.97       C       Unimproved with no buildings for more than 10 years; publicly owned         13       1       A&D Automotive / Princeton Station Garage       Washington Road       1.17       D       Nonconforming use, unsightly appearance, deteriorating conditions, poor site maintenance, insufficient parking						E	Underutilization
Metro Office Building     Name     Non       6     79.01     Vacant approved for 97,000 sf office     Vaughn Drive 10.15     10.15     N/A       6     84.01     Greenbelt     Vaughn Drive office     10.15     N/A       6     84.02     Association for the advancement of mental health     Alexander Road     2.12     E     Underutilization       6     84.03     Princeton Metro Office     Alexander & Vaughn     4.23     N/A       6     84.03     Princeton Metro Office     Alexander & Vaughn     4.23     N/A       6     88     Parking lot (public)     Vaughn Drive     14.97     C     Unimproved with no buildings for more than 10 years; publicly owned       13     1     A&D Automotive / Princeton Station Garage     Washington Road     1.17     D     Nonconforming use, unsightly appearance, deteriorating conditions, poor site maintenance, insufficient parking						Н	Smart growth inconsistency
Building     Smart growth inconsistency       6     79.01     Vacant approved for 97,000 sf     Vaughn Drive     10.15     N/A       6     84.01     Greenbelt     Vaughn Drive     4.11     N/A       6     84.02     Association for the advancement of mental health     Alexander Road     2.12     E     Underutilization       6     84.03     Princeton Metro Office     Alexander & Vaughn Drive     4.23     N/A       6     88     Parking lot (public)     Vaughn Drive     14.97     C     Unimproved with no buildings for more than 10 years; publicly owned       13     1     A&D Automotive / Princeton Station Garage     Washington Road Laio     1.17     D     Nonconforming use, unsightly appearance, deteriorating conditions, poor site maintenance, insufficient parking	6	78.01		Vaughn Drive	10.21	Н	N/A
approved for 97,000 sf office       Numeric       Note         6       84.01       Greenbelt       Vaughn Drive       4.11       N/A         6       84.02       Association for the advancement of mental health       Alexander Road       2.12       E       Underutilization         6       84.03       Princeton Metro Office       Alexander & Vaughn Drive       4.23       N/A         6       84.03       Princeton (public)       Alexander & Vaughn Drive       4.23       N/A         6       88       Parking lot (public)       Vaughn Drive       14.97       C       Unimproved with no buildings for more than 10 years; publicly owned         8       Parking lot (public)       Vaughn Drive       14.97       C       Underutilization, odd shape, interferes with Master Plan proposal for Vaughn Drive extension         13       1       A&D Automotive / Princeton Station Garage       Washington Road Linf       1.17       D       Nonconforming use, unsightly appearance, deteriorating conditions, poor site maintenance, insufficient parking							Smart growth inconsistency
97,000 sf office       97,000 sf office       H       Smart growth inconsistency         6       84.01       Greenbelt       Vaughn Drive       4.11       N/A         H       Smart growth inconsistency       H       Smart growth inconsistency         6       84.02       Association for the advancement of mental health       Alexander Road       2.12       E       Underutilization         6       84.03       Princeton Metro Office       Alexander & Vaughn       4.23       N/A         6       84.03       Princeton (public)       Alexander & Vaughn       4.23       N/A         6       88       Parking lot (public)       Vaughn Drive       14.97       C       Unimproved with no buildings for more than 10 years; publicly owned         13       1       A&D Automotive / Princeton Station Garage       Washington Road       1.17       D       Nonconforming use, unsightly appearance, deteriorating conditions, poor site maintenance, insufficient parking         E       Underutilization, interferes       E       Underutilization, interferes	6	79.01		Vaughn Drive	10.15		N/A
6       84.02       Association for the advancement of mental health       Alexander Road       2.12       E       Underutilization         6       84.03       Princeton Metro Office       Alexander & Vaughn Drive       4.23       N/A         6       84.03       Princeton Metro Office       Alexander & Vaughn Drive       4.23       N/A         6       88       Parking lot (public)       Vaughn Drive       14.97       C       Unimproved with no buildings for more than 10 years; publicly owned         8       Parking lot (public)       Vaughn Drive       14.97       C       Underutilization, odd shape, interferes with Master Plan proposal for Vaughn Drive extension         13       1       A&D Automotive / Princeton Station Garage       Washington Road       1.17       D       Nonconforming use, insufficient parking         E       Underutilization, interferes with Master Plan proposal			97,000 sf			Н	Smart growth inconsistency
6       84.02       Association for the advancement of mental health       Alexander Road       2.12       E       Underutilization         6       84.03       Princeton Metro Office       Alexander & Vaughn Jrive       4.23       N/A         6       84.03       Princeton Metro Office       Alexander & Vaughn Jrive       4.23       N/A         6       88       Parking lot (public)       Vaughn Drive       14.97       C       Unimproved with no buildings for more than 10 years; publicly owned         6       88       Parking lot (public)       Vaughn Drive       14.97       C       Underutilization, odd shape, interferes with Master Plan proposal for Vaughn Drive extension         13       1       A&D Automotive / Princeton Station Garage       Washington Road       1.17       D       Nonconforming use, unsightly appearance, deteriorating conditions, poor site maintenance, insufficient parking	6	84.01	Greenbelt	Vaughn Drive	4.11		N/A
for the       advancement       1.12       1       Cintertumization         6       84.03       Princeton       Alexander & Vaughn       4.23       N/A         6       84.03       Princeton       Alexander & Vaughn       4.23       N/A         6       88       Parking lot (public)       Alexander & Vaughn       4.23       N/A         6       88       Parking lot (public)       Vaughn Drive       14.97       C       Unimproved with no buildings for more than 10 years; publicly owned         8       Parking lot (public)       Vaughn Drive       14.97       C       Unimproved with no buildings for more than 10 years; publicly owned         8       Parking lot (public)       Vaughn Drive       14.97       C       Underutilization, odd shape, interferes with Master Plan proposal for Vaughn Drive extension         13       1       A&D Automotive / Princeton Station Garage       Washington Road       1.17       D       Nonconforming use, deteriorating conditions, poor site maintenance, insufficient parking         E       Underutilization, interferes with Master Plan proposal       E       Underutilization, interferes						Н	Smart growth inconsistency
advancement of mental health       Alexander & Vaughn Drive       H       Smart growth inconsistency         6       84.03       Princeton Metro Office       Alexander & Vaughn Drive       4.23       N/A         6       88       Parking lot (public)       Vaughn Drive       14.97       C       Unimproved with no buildings for more than 10 years; publicly owned         6       88       Parking lot (public)       Vaughn Drive       14.97       C       Unimproved with no buildings for more than 10 years; publicly owned         13       1       A&D Automotive / Princeton Station Garage       Washington Road       1.17       D       Nonconforming use, unsightly appearance, deteriorating conditions, poor site maintenance, insufficient parking         E       Underutilization, interferes with Master Plan proposal       E       Underutilization, interferes	6	84.02		Alexander Road	2.12	E	Underutilization
<ul> <li>Metro Office Drive</li> <li>Metro Office Drive</li> <li>Smart growth inconsistency</li> <li>88 Parking lot (public)</li> <li>Vaughn Drive</li> <li>14.97 C</li> <li>Unimproved with no buildings for more than 10 years; publicly owned</li> <li>E</li> <li>Underutilization, odd shape, interferes with Master Plan proposal for Vaughn Drive extension</li> <li>H</li> <li>Smart growth inconsistency</li> <li>13</li> <li>A&amp;D Automotive / Princeton Station Garage</li> <li>I</li> <li>Metro Office Drive</li> <li>I</li> <li>Metro Office Drive</li> <li>H</li> <li>Smart growth inconsistency</li> <li>H</li> <li>Smart growth inconsistency</li> <li>I</li> <li>I</li> <li>Metro Office Drive</li> <li>III A</li> <li>III A</li></ul>			advancement of mental			Н	Smart growth inconsistency
6       88       Parking lot (public)       Vaughn Drive       14.97       C       Unimproved with no buildings for more than 10 years; publicly owned         6       88       Parking lot (public)       Vaughn Drive       14.97       C       Unimproved with no buildings for more than 10 years; publicly owned         8       Underutilization, odd shape, interferes with Master Plan proposal for Vaughn Drive extension       E       Underutilization, odd shape, interferes with Master Plan proposal for Vaughn Drive extension         13       1       A&D Automotive / Princeton Station Garage       Washington Road       1.17       D       Nonconforming use, unsightly appearance, deteriorating conditions, poor site maintenance, insufficient parking         E       Underutilization, interferes with Master Plan proposal	6	84.03			4.23		N/A
<ul> <li>(public)</li> <li>(public)&lt;</li></ul>						Н	Smart growth inconsistency
<ul> <li>13 1 A&amp;D Washington Road 1.17 D</li> <li>13 A&amp;D Washington Road 1.17 D</li> <li>14 Automotive / Princeton Station Garage</li> <li>E Underutilization, interferes with Master Plan proposal</li> </ul>	6	88		Vaughn Drive	14.97	C	buildings for more than 10
13       1       A&D       Washington Road       1.17       D       Nonconforming use, unsightly appearance, deteriorating conditions, poor site maintenance, insufficient parking         E       Underutilization, interferes with Master Plan proposal						Ε	shape, interferes with Master Plan proposal for
Automotive / Princeton Station GarageHumiligion reduct Fill /DNonconforming use, unsightly appearance, deteriorating conditions, poor site maintenance, insufficient parkingEUnderutilization, interferes with Master Plan proposal						Н	Smart growth inconsistency
with Master Plan proposal	13	1	Automotive / Princeton Station	Washington Road	1.17	D	unsightly appearance, deteriorating conditions, poor site maintenance,
- 6 -				6		Ε	Underutilization, interferes with Master Plan proposal

<u>Block</u>	<u>Lot</u>	<u>Use</u>	Location	<u>Area</u> (acres)	<u>Criteria</u>	<u>Reason for Determination</u>
					Н	for Vaughn Drive extension Smart growth inconsistency
13	9	Sav-a-tree, All Aboard Pet Grooming, Princeton	Washington Road	.96	С	On N.J.D.E.P. 2004 list of sites with on site sources of contamination, Health Dept. record of contamination
		Windsor News			D	Non-conforming use
		Service			E	Underutilization, interferes with Master Plan proposal for Vaughn Drive extension
					Н	Smart growth inconsistency
13	10	Vacant	Washington Road	.46	С	Unimproved without building for over 10 yrs.
					E	Interferes w/Master Plan proposal for Vaughn Drive, undersized for the zone, underutilization
					Н	Smart growth inconsistency
13	11, 13	Residence	Washington Road	.69	D	Building in excess of 50 yrs. (1900) Nonconforming use, interferes with Vaughn Drive extension
					E	Underutilization, interferes with Master Plan proposal for Vaughn Drive, history of tax delinquency
					Н	Smart growth inconsistency
13	12	Residence	Washington Road	.96	D	Building in excess of 50 yrs. (1900) – Nonconforming use
					Н	Smart growth inconsistency
57	1	Vacant	Alexander Road	1.08	C	Unimproved without a building for more than 10

<u>Block</u>	<u>Lot</u>	<u>Use</u>	<u>Location</u>	<u>Area</u> (acres)	<u>Criteria</u>	<b>Reason for Determination</b>
						years
					E	Underutilization, odd shape
					Н	Smart growth inconsistency

## PROPERTIES IN THE PRINCTON JUNCTION STUDY AREA (EAST OF THE TRAIN STATION)

<u>Block</u>	<u>Lot</u>	<u>Use</u>	<u>Location</u>	<u>Area</u> (acres)	<u>Criteria</u>	<b>Reason for Determination</b>
5	19	Ellsworth	Cranbury Road	3.92	В	Discontinued use
		Shopping Center (rear lot)			D	Deteriorating conditions – evidence of vandalism
					Е	Underutilization
					Н	Smart growth inconsistency
5	20	Ellsworth Shopping Center (front	Cranbury Road	3.18	D	Deteriorating conditions – poorly designed on-site circulation and parking
		lot)			Н	Smart growth inconsistency
6	67	Parking (public)	Wallace Road	3.10	С	Unimproved with building for more than 10 years, publicly owned
					E	Underutilization
					Н	Smart growth inconsistency
6	68	8 Parking (public) & circulation	Wallace Road	2.64	С	Unimproved with buildings for more than 10 yrs, publicly owned
					E	Underutilization
		÷			Н	Smart growth inconsistency
6	69	Parking (public)	Wallace Road	5.99	C	Unimproved with buildings for more than 10 yrs, publicly owned
					Е	Underutilization
					Н	Smart growth inconsistency
6	70	Parking (public)	Wallace Road	.23	С	Unimproved with buildings for more than 10 yrs, publicly owned

<u>Block</u>	<u>Lot</u>	<u>Use</u>	Location	<u>Area</u> (acres)	<u>Criteria</u>	Reason for Determination
					E	Underutilization
					Н	Smart growth inconsistency
6.20	20	Schleberger	Wallace Road	13.21	E	Underutilization
					Н	Smart growth inconsistency
6.20	21	Lucar/PNC	Rt. 571	1.06		Redeveloping as a PNC branch bank
					Н	Smart growth inconsistency
6.20	22	Acme Shopping Center Inc. Fleet Bank	Rt. 571	6.99 (part)	D	Deteriorating conditions due to deferred maintenance, outmoded appearance
					Е	Underutilization
					Н	Smart growth inconsistency
6.20	49	Coldwell Bank	Rt. 571	1.2	D	Unsightly façade, little or no landscaping, poorly designed circulation & parking pattern, lack of pedestrian access
					Ε	Right-of-way acquisition for Rt. 571 improvement may interfere with site access and parking
					Н	Smart growth inconsistency
6.20	73	Sunoco Service Station	Rt. 571	1.36	C	On N.J.D.E.P. 2004 list of sites with on-site contamination sources, Health Dept. record of contamination
					Н	Smart growth inconsistency
6.20	74	Shell Service Station	Rt. 571	.60	D	Non-conforming use
		Station			E	Undersized for the zone
			- 10 -			

<u>Block</u>	<u>Lot</u>	<u>Use</u>	Location	<u>Area</u> (acres)	<u>Criteria</u>	<u>Reason for Determination</u>
					Н	Smart growth inconsistency
6.20	83	Sovereign	Rt. 571	1.17		N/A
		Bank			Н	Smart growth inconsistency
12.04	2	Residence	Rt. 571	2.16	D	Non-conforming use, deteriorating condition
					E	Underutilization
					Н	Smart growth inconsistency
12.04	10	Auto Repair	Rt. 571 & Cranbury	1.28	D	Building over 50 yrs. (1938), deteriorating condition, unsightly appearance, lack of site maintenance, lack of pedestrian access, undefined curb cut
12.04 (cont'd)	10				Ε	Underutilization, history of tax delinquency, right-of way required for Rt. 571 widening will impact site access
					Н	Smart growth inconsistency
12.04	17	Macli Center (retail)	Rt. 571	1.23	D	Deteriorating conditions, poor site maintenance, poor parking arrangement
					E	Underutilization (partial)
					Н	Smart growth inconsistency
12.04	18	Sun National Bank	Rt. 571	2.16	D	Non-conforming use as a freestanding bank
					Н	Smart growth inconsistency
12.04	25	Professional office & commercial	Rt. 571	1.61	D	Non-conforming use and excess FAR, unsightly appearance, outmoded building design (office access from side of

-

<u>Block</u>	<u>Lot</u>	<u>Use</u>	<u>Location</u>	<u>Area</u> (acres)	<u>Criteria</u>	<b>Reason for Determination</b>
						building, not visible from street), poorly designed circulation & parking pattern, poor pedestrian access, insufficient on-site parking
					Н	Smart growth inconsistency
12.04	26	Weichert Realtors	Rt. 571	.39		N/A
		Tearlors		Н	Smart growth inconsistency	
12.04	27	55 Princeton Hightstown	Rt. 571	3.20	E	Odd property shape
		office			Н	Smart growth inconsistency
59	1, 2, 3	Board of Education Garage & Railroad	Wallace Rd. & Rt. 571	1.08	С	Health Dept. record of contamination, publicly owned
		Kumbuu			D	Building over 50 yrs. of age (1957), unsightly appearance, poor site maintenance, truck trailer used for storage, poorly designed circulation and parking pattern (undefined curb cut, inadequate turnaround areas), poor pedestrian access
					Е	Underutilization
					Н	Smart growth inconsistency
64	170.1	Vacant	Wallace Road	.42	E	Undersized, odd shape
					Н	Smart growth inconsistency

- ----

F:\West Windsor\WWP\Wwp-047\Reports\2005\12-12-05 REVISED Redevelopment Study Report\APPENDIX C.doc

## **APPENDIX D**

## LIST OF CURRENT PROPERTY OWNERSHIP BY BLOCK AND LOT

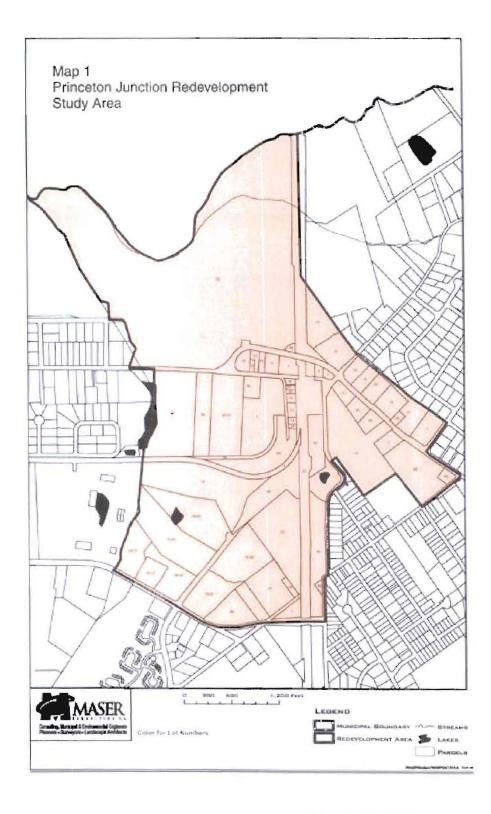
BLOCK	LOT	LOCATION	OWNER	OWNER ADDRESS		
5	8.05	3740 BRUNSWICK PK	LABCO INC - DAVID SARNOFF RES. CTR	201 WASHINGTON RD RM3-181	PRINCETON NJ	08540.0432
5	14	RIGHTSTOWN RD	NATIONAL RAILROAD PASSENGER CORP	400 NORTH CAPITOL ST NW	WASHINGTON DC	20001
5	19	15 CRANBURY RD REAR	PEREIRA INVESTMENT CORP	626 SCHUYLER AVE	Kearny nj	07032
5	20	19 CRANBURY RD	ELLSWORTH REALTY ASSOCIATES, LLC	148 FAIRWAY DR	PRINCETON, NJ	08540
5	78	WASHINGTON RD	CARNEVALE GARY & ERCOLE & LUIGI	5 FARMINGTON CT	PRINCETON JCT NJ	08550
6	6	RTE 1 TO PRIN JCT STAT	N J DEPT OF TRANSPORTATION	1035 PARKWAY AVE -CN600	TRENTON NJ	08618
6	8	14 WASHINGTON RD	WASKINGTON PARK DEVELOPMENT LLC	150 E. S2ND STREET	NEW YORK, NY	10110
6	9	31 STATION DR	CHOI, YOUNG SOOK/MAN JA & JAMIE CHOI	27 STEEPLE CHASE RD	MILLSTONE, NJ	08691
6	10	37 STATION DR	HURLEY, WILLIAM J ET UX	P O BOX 7055	PRINCETON NJ	08543
6	12	43 STATION DR	SIDETRAX INC	P O BOX 3097	PRINCETON NJ	08540
6	14	VAUGHN DR REAR	ANTRAK-ACCTS PAYABLE - 3614	P O BOX 8290	P <b>RILADELP</b> HIA PA	19101
6	16.01	845 ALEXANDER RD	STRIPER PARTNERS LLC INEXUS PROP	1333 BRONSWICK PIKE #200	LAWRENCEVILLE, NJ	08648
6	16.02	845 ALEXANDER RD REAR	WEST WINDSOR PARKING AUTHORITY	P.O. BOX 58	PRINCETON JCT. NJ	08550
6	17	101 OLD ALEXANDER RD	WEST WINDSOR TOWNSHIP	PO BOX 38	WEST NINDSOR NJ	08550
6	18	151 OLD ALEXANDER RD	NJ DEFT OF TRANSPORTATION	1035 PARKWAY AVE CN 600	TRENTON NJ	08618
6	27 <sub>.</sub>	RTE 571 TO ALEXANDER RD	NATIONAL RAILROAD PASSENGER CORP	400 NORTH CAPITOL ST NW	WASHINGTON DC	20001
6	32	877 ALEXANDER RD	WEST WINDSOR TOWNSHIP	P O BOX 38	WEST WINDSOR NJ	08550
6	33	201 OLD ALEXANDER RD	NJ DEPT OF TRANSPORTATION	1035 PARKNAY AVE CN 600	TRENTON NJ	09618
6	41	35 STATION DR	WEINGART JOSEPH C & JANES S	35 STATION DR	PRINCETON JCT NJ	08550
6	44	45 STATION DR	NJ TRANSIT CORP - PROPERTY MANAGEME	ONE PENN PLAZA E	NEWARK NJ	07105.2246
6	48	70 WASKINGTON RD	PAR SIGHTED INVESTMENT LLC	P 0 BOX 3081	PRINCETON NJ	08543
6	54	50 WASHINGTON RD	NASSAU TOWER REALTY LLC	619 ALEXANDER RD JRD FL	PRINCETON NJ	OB540
6	\$5.01	34 - 44 WASHINGTON RD	BERK-COMEN ASSOC @ -MANHATTAN M	2657 E 14TX ST	BROOKLYN NY	11235
6	57	33 STATION DR	WEINGART CHARLES J JR ET UX	33 STATION DR	PRINCETON JCT NJ	08550
6	64	861 ALEXANDER RD	GHO VENTURES LLC	51 CHERRY BROOK RD	PRINCETON, NJ	08540
6	65	WASHINGTON RD REAR	N J DEPT OF TRANSPORTATION	1035 PARKNAY AVE CN 600	TRENTON NJ	08618
6	66	STATION DR	MTRAK	400 NO CAPITAL ST	WASHINGTON DC	20001
6	67	WALLACE RD	MTRAK	400 NO CAPITAL ST	WASHINGTON DC	20001

6	70	925 ALEXANDER RD	WEST WINDSOR PARKING AUTHORITY	P 0 BOX 58	PRINCETON JCT HJ	08550
6	76	20 WASHINGTON RD	WASHINGTON PROP MNGMNT IN-LINSEIS	P.O. BOX 666	PRINCETON JCT NJ	08550
6	78.01	5 VAUGHN DR	VAUGHN PRINC ASSOC - NACK-CALI RLTY	11 COMMERCE DR -T DECARO	CRANFORD NJ	07016
6	79.01	3 VAUGHN DR	VAUGEN PRINC ASSOC. LLC-CALI REALTY	11 COMMERCE DR -T. DECARO	CRANFORD NJ	07016
6	84.01	817 ALEXANDER ROAD	PRINC METRO C/O PROXAIR ENERGY	UBAR21 1 EXECUTIVE DR-401	SOMERSET, NJ	08873
6	84.02	819 ALEXANDER RD	ASSOC FOR ADVANCEMENT OF MENTAL HEA	819 ALEXANDER RD	PRINCETON NJ	08543
6	84.03	821 ALEXANDER ROAD	PRINCETON METRO CO. LLC	C/O HILTON 194 NASSAU ST	PRINCETON, NJ	08542
6	88	VAUGHN DR REAR	N J DEPT TRANSPORTATION	1035 PARKWAY AVE CN 600	TRENTON NJ	08618
6.20	20	20 WALLACE RD	ELECTRO MECHANICAL RESEARCH INC	20 NALLACE ROAD	PRINCETON JCT., NJ	08550
6.20	21	38 HIGHTSTOWN RD	PNC BANK, NATIONAL ASSOC 19TH FLOOR	620 LIBERTY AVE 2 PNC PER	PITTSBURGH, PA	15222
6.20	22	64 HIGHTSTOWN RD	PENN WINDSOR PLAZA LLC - MC DOWELL	2650 WESTVIEW DR	WYOMISSING PA	19610
6.20	49	50 HIGHTSTOWN RD	TROMPSON REALTY CO OF PRINCETON INC	195 NASSAU ST	PRINCETON NJ	08540
6.20	73	56 RIGHTSTOWN RD	SUN REF & MARK CO - R E TAX DEPT	TEN PENN C-1801 MARKET ST	PHILADELPHIA PA	19103
6.20	74	74 HIGHTSTOWN RD	MERRITT O ENTP-MOTIVA ENT \$138554	FAC 10 MS 1054 BOX 36230	LOUISVILLE, KY	40233.4230
6.20	83	44 HIGHTSTOWN RD	S-BNK PRINCETON -TRAMMELL CROW CO	P 0 BOX 14115	READING PA	19612
12.04	2	61 HIGHTSTOWN RD	CONJ PLAZA, LLC	3499 HIGHWAY \$9 SUITE 1E	FREEHOLD, NJ	07728
12.04	10	39 HIGHTSTOWN RD	SWINGLE ALVIA B. 6 PATRICIA N.	P.O. BOX 5	PRINCETON JCT NJ	08550
12.04	17	41 HIGHTSTOWN RD	MACLI ALFRED G. & JACQUELINE	317 SKED ST	PENNINGTON NJ	08534
12.04	18	47 HIGHTSTOWN RD	ABK REAL ESTATE LLC ISUN NATL BANK	226 LANDIS AVENUE	VINELAND, NJ	08360
12.04	25	43 HIGHTSTOWN RD	PRINCETON NICROFILM CORP.	43 RIGHTSTOWN RD	PRINCETON JCT NJ	08550
12.04	26	53 HIGHTSTOWN ROAD	NBICKERT JAMES & WEICHERT REALTORS	P O BOX 442	NEW VERNON NJ	07976
12.04	27	55 HIGHTSTOWN RD	PRINCETON 55 ASSOCIATES NJP	88 MIAN 5 GATESHEAD DR	BRIDGEWATER NJ	08807
13	1	11 WASHINGTON RD	CARNEVALE GARY & BRCOLE & LUIGI	5 FARMINGTON CT	PRINCETON JCT NJ	06550
13	9	19 WASHINGTON RD	PRINCETON WINDSOR NEWS SERVICE	PO BOX 603	PRINCETON NJ	08540
13	10	25 WASHINGTON RD	CARNEVALE, GARY	5 FARMINGTON CT	WEST WINDSOR, NJ	08550
13	11	29 WASHINGTON RD	CARNEVALE, GARY	5 FARMINGTON CT	WEST WINDSOR, NJ	08550
13	12	31 WASHINGTON RD	SCHAFER HENRY L JR ET UX	54 CRANBURY RD	REST WINDSOR NJ	08550
59	1	HIGHTSTOWN RD	WEST NINDSOR TOWNSHIP	РО ВОХ 38	WEST WINDSOR NJ	08550

59	3	HIGHTSTOWN RD	AMTRAK TAX & INSURANCE DEPARTMENT	400 N CAPITOL ST NW	WASHINGTON DC	20001
64	170.01	WALLACE RD	HALL JOSEPH W	229 VILLAGE RD E	WEST WINDSOR NJ	08550

.





Princeton Junction Redevelopment Area Determination of Need Township of West Windsor



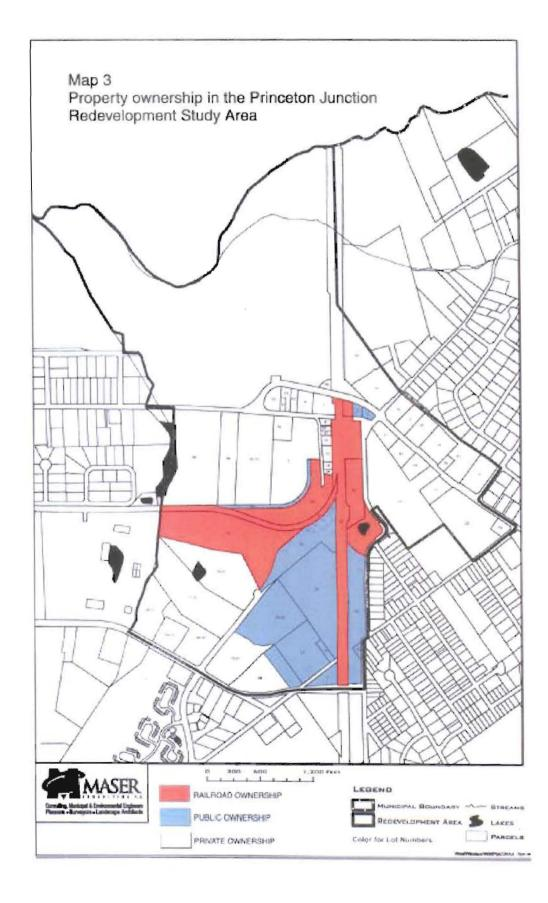
## Map 2

Aerial Photograph of the Princeton Junction Study Area and its surroundings



Timeton suletion Redevelopment Area Determination of Need Township of West Windsor

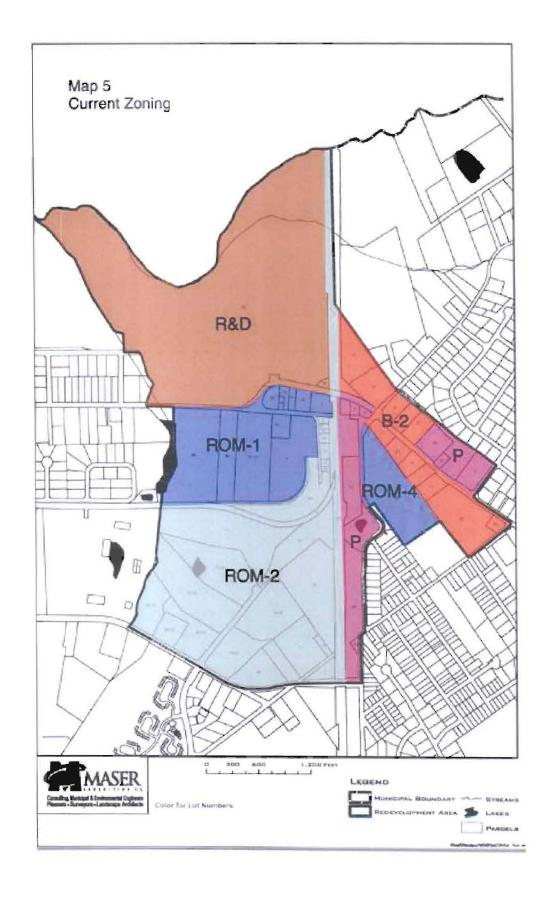




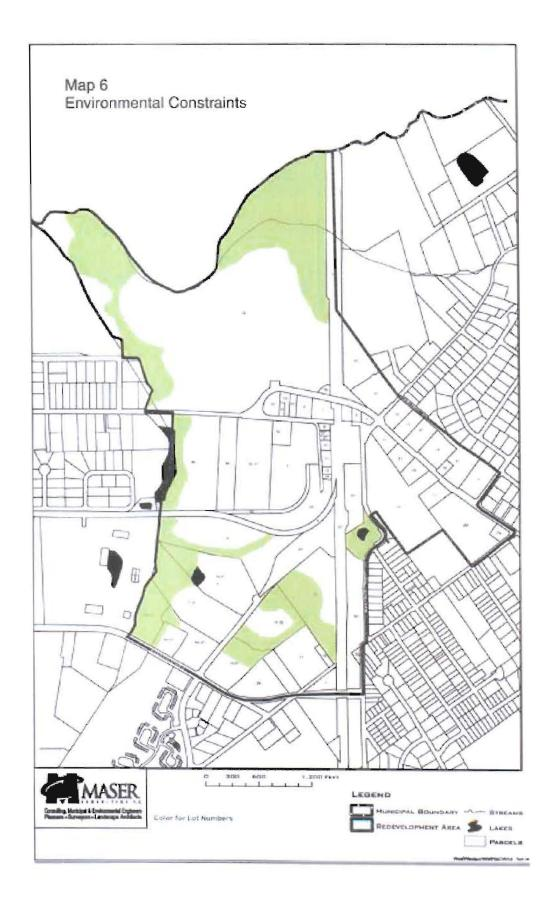




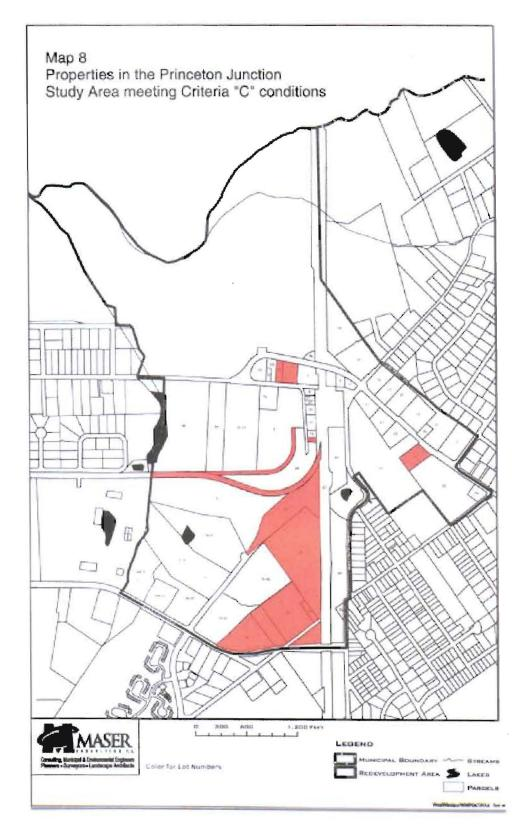




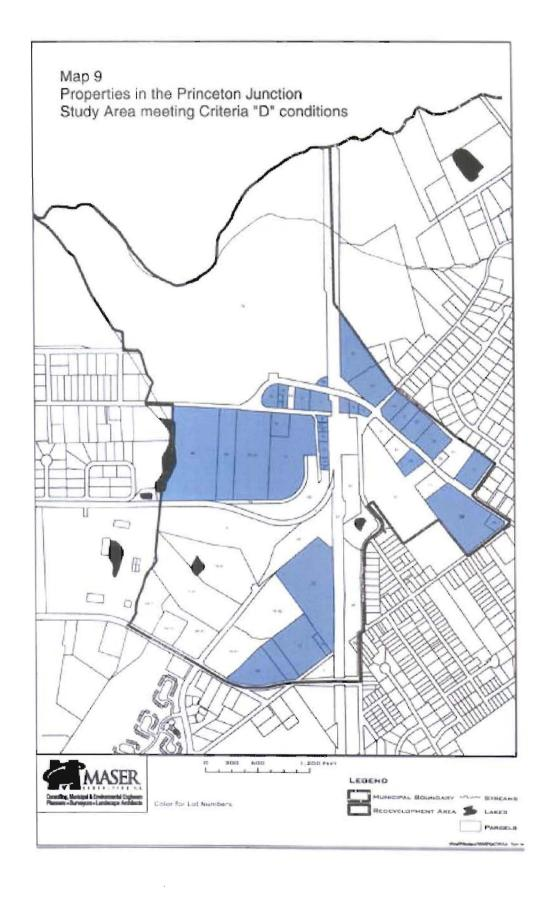




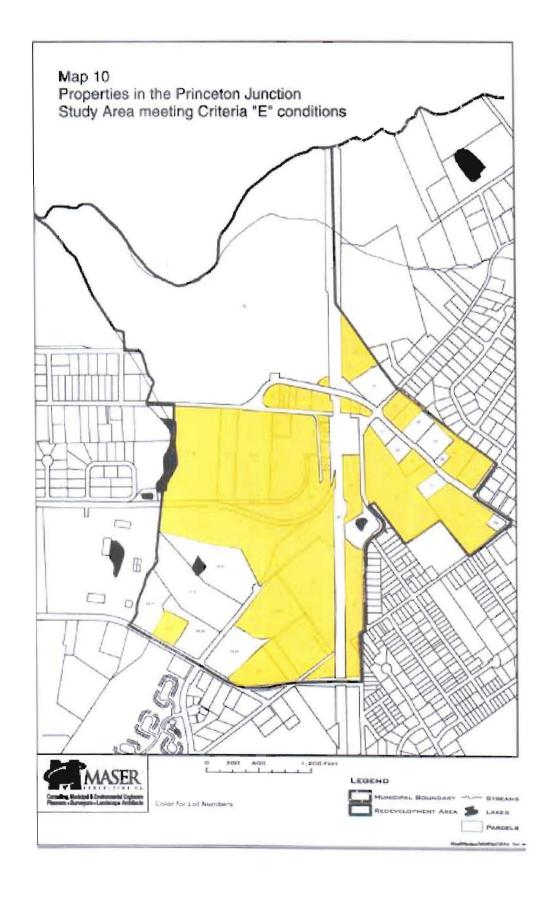




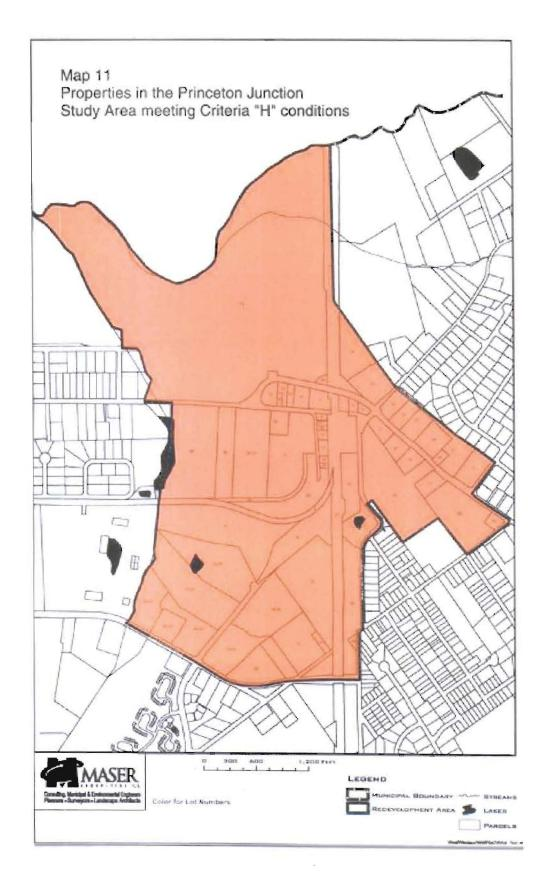
















Township of West Windsor